
## MODERN DOWNTOWN CONDO

51 Clarington Blvd

Investor information



INNOVATIVE,
EXCITING,
AFFORDABLE.
EXPERIENCE THE
BEST BOWMANVILLE
HAS TO OFFER.

## AN ADDRESS WITH SUBSTANCE AND STYLE.

MODO Condo at 51 Clarington Boulevard offers 1-bedroom, 2-bedroom, 2-bedroom plus den, and 3-bedroom plus den suites. Each one with an opulent offering of features and finishes you won't find with any other builder. Suite windows are big and bright allowing for ample amounts of light to greet each and every resident. The suites are spacious offering a host of elegant living and entertaining spaces, modern kitchens as well as soothing and serene bedrooms.



### MODO 51 DEMOGRAPHICS.

### AREA **STATS**

92,013

9,167

1,105

AVERAGE AGE

38.9

63% **MARRIED OR** LIVING COMMON LAW

37% **NOT MARRIED OR LIVING COMMON LAW** 

\$95,753

SOURCE: STATISTICS CANADA

### BOWMANVILLE STATS

39,371

36

**15-64** YEARS OLD 67.8%

\$91,193

SOURCE: STATISTICS CANADA

62

38

TOTAL PRIVATE DWELLINGS 14,263

	2001	2006	2011	2016	2021
Clarington Population	69,834	77,820	84,548	92,013	108,100*
% Change from Previous Census		11.4%	8.6%	8.8%	17.5%*
Durham Region Population	506,901	561,258	608,124	645,862	809,990**
% Change from Previous Census		10.7%	8.4%	6.2%	25.4%
Ontario Population	11,410,045	12,160,282	12,851,821	13,448,494	14,980,422***
% Change from Previous Census		6.6%	5.7%	4.6%	11.4%**

SOURCE: STATISTICS CANADA 2001, 2006, 2011, 2016


\*ESTIMATED HEMSON


<sup>\*\*</sup>SOURCE: DURHAM REGIONAL OFFICIAL PLAN AMENDMENT NO. 128

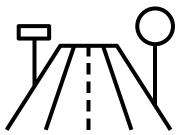
<sup>\*\*\*</sup> STATISTICS CANADA ESTIMATES AND ONTARIO MINISTRY OF FINANCE PROJECTIONS












### **3 MAJOR HIGHWAYS**

ONTARIO HIGHWAY 401 HIGHWAY 407 EXPRESS TOLL ROUTE ONTARIO HIGHWAY 35/115



### 205 KM

TO CLOSEST US BORDER




### CP & CN RAIL

2 NEW GO TRAIN STATIONS BEING CONSTRUCTED AND WILL BE IN OPERATION BY 2025



### 80 KM

TO PEARSON INTERNATIONAL AIRPORT



### **PORTS**

SEAWAY DEPTH DOCKING FACILITIES AT ST. MARYS CEMENT IN BOWMANVILLE

REGIONAL PORT FACILITIES - OSHAWA (20 KM)
AND TORONTO (75 KM)

### DRIVING DISTANCE

TORONTO 75 km | 55 mins

PRINCE EDWARD COUNTY 132 km | 1.5 hrs

SCARBOROUGH 52 km | 35 mins

VAUGHAN 82 km | 54 mins MARKHAM 65 km | 43 mins

WHITBY 26 km | 22 mins

OSHAWA 22 km | 20 mins

MISSISSAUGA 97 km | 1 hr



## GROWTH TRENDS - 2019 HIGHLIGHTS.

O Clarington made up 8.4% of Durham Region's residential building permit value and 4.4% of Durham Region's non-residential building permit value.

- Building Permits < \$1 Million,</li>6 Residential and14 Non-residential
  - 36% Townhouse
  - 27% Single detached
  - 35% Apartment
  - 2% Semi-detached
  - 284 New residential units
- 75% of Clarington's residential growth was within the built boundary.
- Between 2015 201920% of new residentialconstruction in Durham Regionwas in Clarington.

SOURCE: CLARINGTON.NET





### Average selling price

Detached \$587,000

Townhouse \$450,000

Condo \$348,000

2019 Sales Total 1.819

SOURCE: CLARINGTON.LISTING.CA

### Investment

- 55% Single detached house
- 17% Apartment 5 or more stories
- 5% Semi-detached house
- 8% Row house
- 3% Flat in a duplex
- 10% Apartment fewer than 5 stories
- 2% Movable dwellings

SOURCE: STATISTICS CANADA



### 2020 MARKET STATS.

### Condominium Apartment Market Summary Third Quarter 2020

	2020		2019		
	Sales	Average Price	Sales	Average Price	
Total TRREB	7,072	\$633,484	6,398	\$584,746	
Halton Region	400	\$560,570	284	\$500,941	
Peel Region	895	\$521,588	908	\$469,381	
City of Toronto	4,770	\$680,963	4,467	\$628,281	
York Region	723	\$579,509	570	\$530,718	
Durham Region	227	\$427,298	147	\$380,256	
Other Areas	57	\$434,642	22	\$354,666	

SOURCE: TRREB.CA

O Durham Region reported a
42% increase of home sales
in October 2020. The average
selling price in Durham Region
reached \$740,436 representing
a 21% increase from the same
time last year.

SOURCE: CREASTATS.CREA.CA

Activity declined across
all GTA housing markets in
Q3 2020, apart from Durham
Region, which saw its
sales-to-new listings ratio
(SNLR) rise about 10
percentage points to 72%.
40% is typically considered
a "buyer's market."

Durham Region - Average

Lease Rate for Apartments

• One-Bedroom: \$1,804/month

• Two-Bedroom: \$2,199/month



- Clarington Average Lease Rate for Apartments
  - One-Bedroom: \$1,733/month
  - Two-Bedroom: \$1,959/month
  - SOURCE: TRREB.CA
- 12.37% increase in the average apartment price from 2019 to 2020.
- Durham Region Vacancy Rate: 0.4% source: trreb.ca
- MLS Home Price Benchmark Pricing
   is steadily increasing in Durham Region.
- Dercentage change at 12.41% is 2.1 times higher than the TRREB Total Average at 6.15%.
- Higher Year-to-Year Percentage increase than Peel Region, Halton and York Region.

SOURCE: TRREB.CA

# The state of the s

## ECONOMIC DEVELOPMENT.

### 407 Extension

Highway 407 has been extended by about 22 kilometres from Harmony Road in Oshawa to Highway 35/115 in Clarington. This includes the construction of Highway 418, a new fourlane, 10 kilometre highway that connects Highway 407 to Highway 401 running north/ south.

SOURCE: CLARINGTON.NET

### Darling Refurbishment

The Darlington Nuclear Generating
Station which produces 20% of
Ontario's electricity, is working on the
mid-life refurbishment of the station,
which will extend the life of the
station by 30 years. This is expected
to generate a total of \$89.9 billion in
economic benefits for Ontario, create
14,200 jobs per year, and boost
personal income by an average of \$1.6
billion on an annual basis. The Ontario
Power Generation hopes to complete
the refurbishment project by 2025.

SOURCE: OPG.COM

### Port Granby

The Port Granby Project is part of the Government of Canada's Port Hope Area Initiative (PHAI). The goal is to cleanup historic low-level radioactive waste found in the Municipalities of Clarington and Port Hope.



### Major Projects Contributing to Growth

- Ontario Power Generation Headquarters
- Toyota Eastern Canada Parts
   Distribution Centre
- GO Transit Lakeshore East Extension

### Current Initiatives:

- Electric Vehicle Charger Network
- Affordable Housing Tool Kit
- Municipal-Wide Zoning Update

SOURCE: CLARINGTON.NET

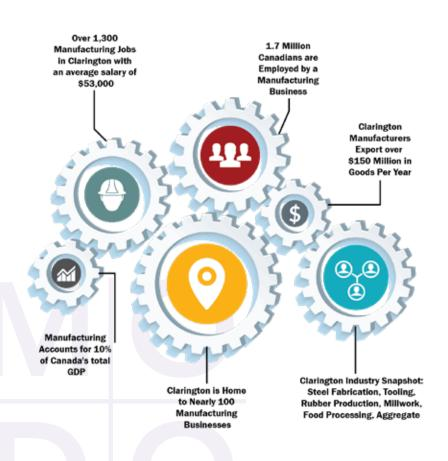
Clarington was awarded the Eric Krause Innovative Plans/Policies/
Initiatives Award in 2017 for its Port Granby Natural Reserve Proposal.

The proposal was recognized for its "ecology-first" vision for the restoration of a former low-level radioactive waste site. This award represents forward-thinking efforts to encourage positive change with respect to the natural environment.

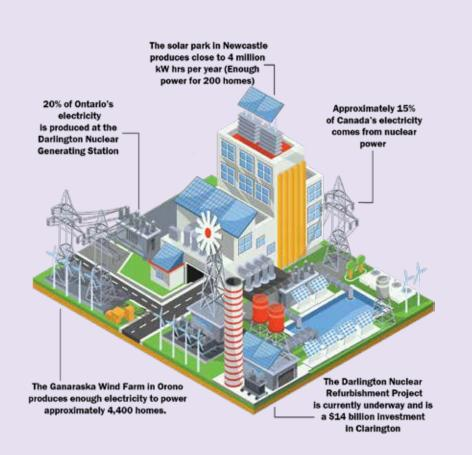




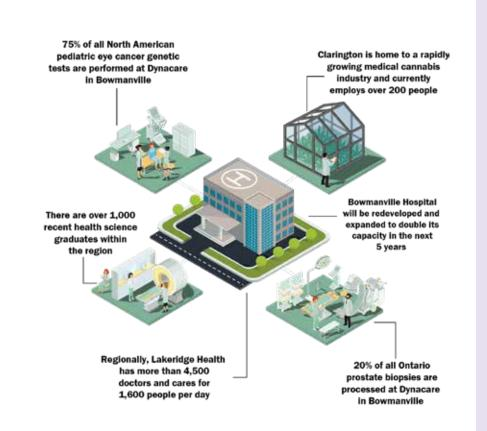
## Manufacturing in Clarington.



## Energy in Clarington.



## Life Science in Clarington.



## TOP EMPLOYERS.

- Ontario Power Generation
- Darlington Nuclear Generating Station
- Municipality of Clarington
- Lakeridge Health Bowmanville
- St. Marys Cement Group
- Algoma Orchards
- Ell-Rod Holdings Inc.

SOURCE: OPG.COM





VISITS TO CLARINGTON
WERE FOR RECREATIONAL
PURPOSES



27%

VISITS WERE FOR LARGE SCALE ATTRACTIONS



2.2 MILLION

TOURISM RELATED VISITS IN 2013



\$140 MILLION

IN TOURISM RELATED REVENUES





600

JOBS IN TOURISM INDUSTRY





APPLE ORCHARDS

10%
AVERAGE GROWTH OF
CLARINGTON'S TOURISM

PAST 3 YEARS

INDUSTRY OVER THE

HIGHER THAN THE AVERAGE ACROSS CANADA



MORE THAN **150,000** 

VISITORS TO BRIMACOMBE SKI HILL EACH YEAR



MORE THAN
300,000
VISITORS TO CANADIAN

TIRE MOTORSPORT PARK EACH YEAR





20
TOURISM ATTRACTIONS
IN CLARINGTON









### **Walking Score**

• Walk Score: **63 – Somewhat walkable** 

### **Transit**

- GO Station 4 min walk
- GO Transit to Toronto 1 hr 45 min

### **Daycares**

- Leep Daycare 3 min drive
- Waverlea Before and After School Club -

### 4 min drive

- B K Child Care Services 5 min drive
- Kawartha Child Care Services **12 min drive**

### Universities

- Ontario Tech University **19 min**
- Durham College 23 min
- Centennial College **36 min drive**
- York University **47 min drive**
- McLaughlin College **50 min drive**
- Medix College **50 min drive**
- Ryerson University **50 min drive**
- University of Toronto **54 min drive**
- Humber College North Campus **55 min drive**
- Smith School of Business in Toronto –

### 55 min drive

- Victoria University **55 min drive**
- George Brown College 1 hr drive
- Academy of Learning College 1 hr drive
- Canadian College of Business, Science and Technology – 1 hr drive
- Humber College Lakeshore Campus –

### 1 hr 10 min

Queens University – 1 hr 52 min

### **Golf Courses**

### Within 15 - 20 min drive from MODO

- Harmony Creek Golf Centre Ltd
- Pebblestone Golf Course
- Quarry Lakes Golf & Recreation
- Bowmanville Golf and Country Club
- Ayren Links Golf & Country Club
- Stonehenge Golf Club
- Newcastle Golf and Country Club

### **Trails**

- Rotary Park 3 min drive
- Baseline Park 6 min drive
- Northglen Neighbourhood Park 6 min drive
- Guildwood Park **7 min drive**
- Bowmanville Off Leash Dog Park 9 min drive
- Waterfront Trail 9 min drive
- Bowmanville Harbour Conservation Area –

### 10 min drive

• Port Darlington East Beach Park -

### 10 min drive

- Soper Creek Trail 10 min drive
- Tooley's Mill Park **11 min drive**
- Stephen's Gulch Conservation Area –

### 12 min drive

- Orono Crown Lands 15 min drive
- Samuel Wilmot Nature Area 15 min drive
- Darlington Provincial Park **17 min drive**